Planning Committee Meeting 21st April 2021

Residential development of up to 160 dwellings with vehicular access onto Broadway and Milton Drive, car parking, roads, landscaping and associated works and infrastructure following demolition of existing buildings

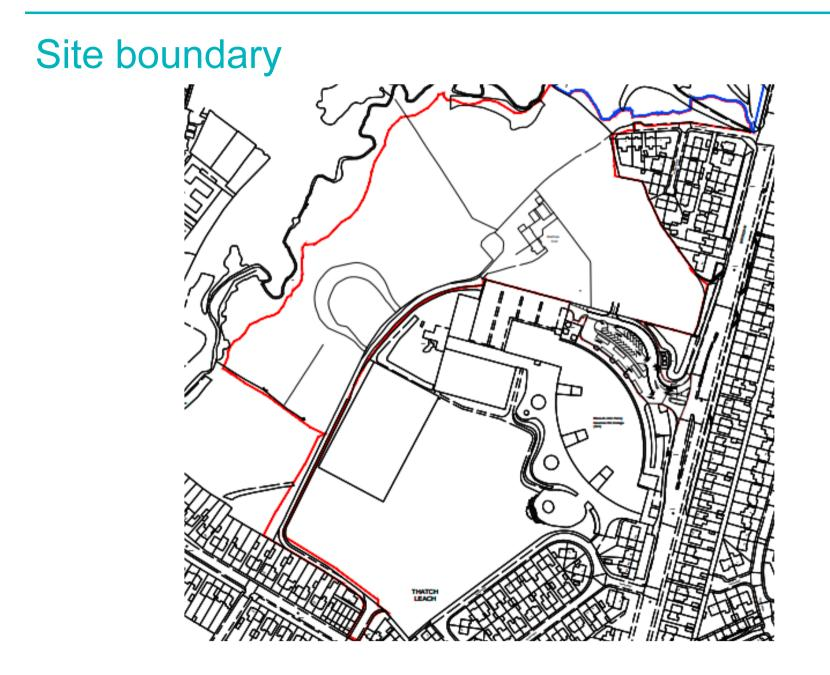
Land to the west of Broadway and Milton Drive, Chadderton

Oldham Council

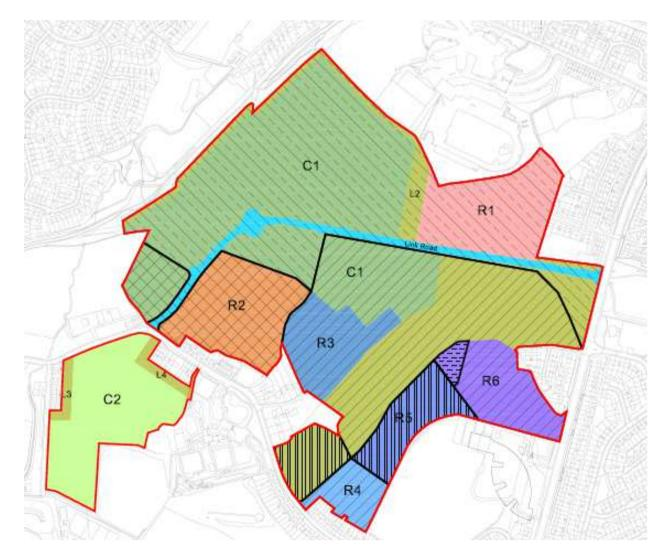
Application No. FUL/345659/20

Aerial view





Phasing plan



Proposed site layout



Access from Broadway



Position of site access (within and outside the site)





Temporary construction access from Foxdenton Lane



Initial construction route





Views across southern part of application site



View across proposed linear park towards site



View towards site from Lydia Becker Way



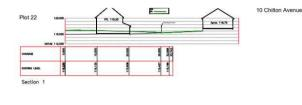
Boundary to properties on Chiltern Avenue/Broadway



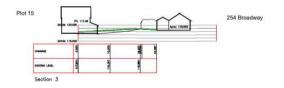
Views from Milton Drive (outside and within the site)




Sections to existing properties













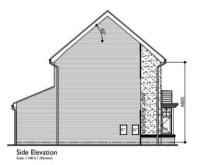
Street scenes

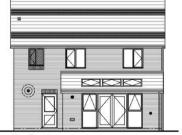


Example house types

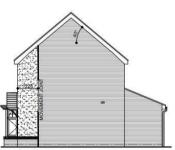


Front Elevation



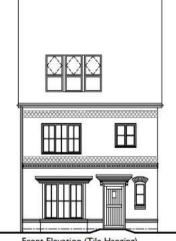


Rear Elevation



Side Elevation





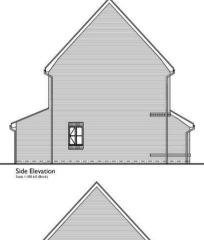


Example house types





Rear Elevation





Example house types



Front Elevation (Brick)

1000 Mar 100



Front Elevation (Render) Scale 1:100



Front Elevation Scale 1:100



Rear Elevation Scale 1:100



Scale 1:100



Side Elevation Scale 1:100